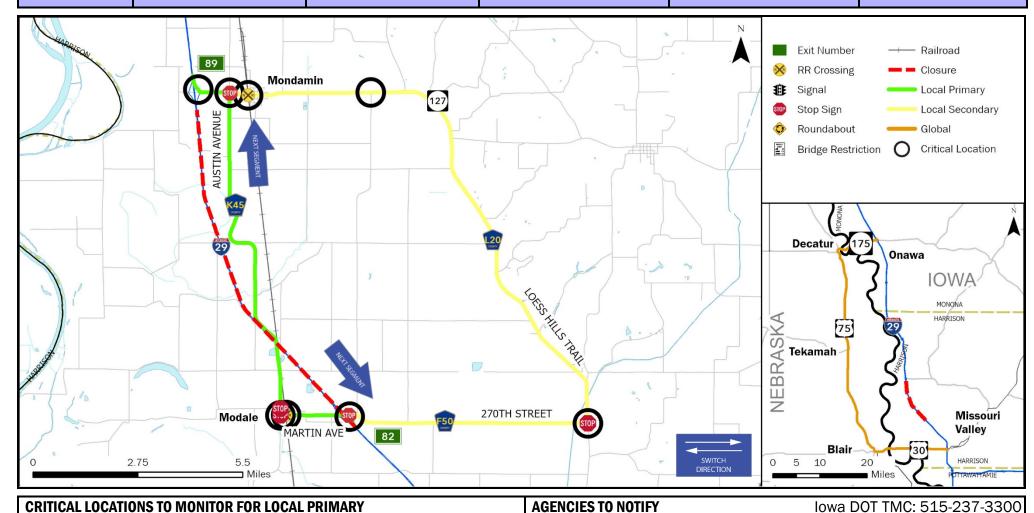
FREEWAY DIVERSION

HARRISON COUNTY I-29 NORTHBOUND IOWA

FROM: Exit 82 (F50) TO: Exit 89 (IA 127) **PLAN 2905** 1/7



I-29 NB Off Ramp to Martin St WB Martin St WB at UP RR Crossing Main St NB at Modale (two stop signs) K45/Austin Ave NB to IA 127 WB IA 127 WB to I-29 NB On Ramp I-29 NB Off Ramp to F50/270th St EB

F50/270th St EB to Loess Hills Trail NB IA 127 EB at Garland Ave IA 127 EB at UP RR Crossing IA 127 EB to I-29 NB On Ramp

Harrison County Emergency Communications Center Iowa State Patrol Comm. Center Nebraska State Patrol Comm. Center Washington County, NE Emergency Communications Center Burt County, NE Emergency Communications Center

712-644-2353 800-525-5555 402-331-3333 402-426-6868 402-374-2924

LOCAL	GLOBAL	CRITICAL	RESPONSE	AGENCY	DMS	TRAFFIC
DETOUR	DETOUR	LOCATIONS	PLAN	CONTACTS	MESSAGES	CONTROL
1/7	2/7	3/7	4/7	5/7	6/7	7/7

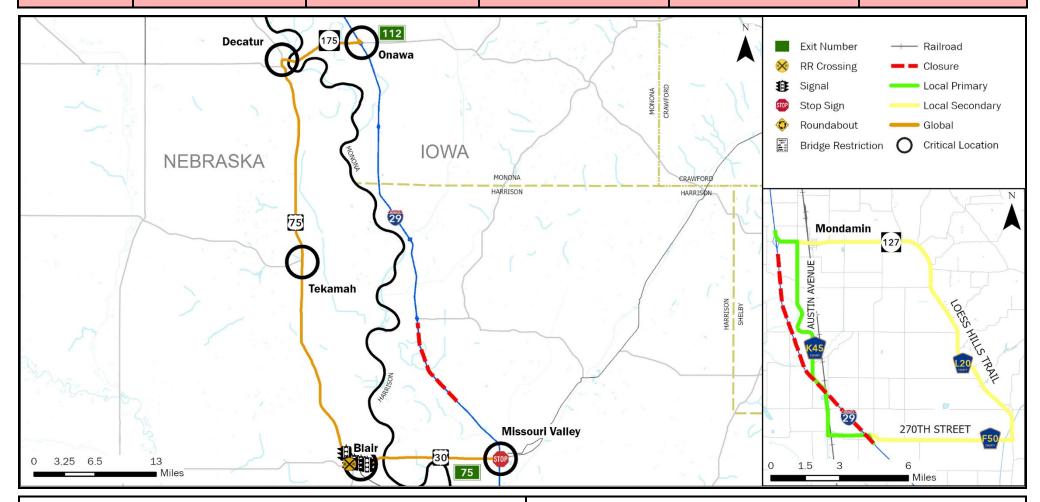
lowa DOT TMC: 515-237-3300 ENSURE ALL OVERWEIGHT AND OVERSIZE VEHICLES ARE PARKED SAFELY Last update: 12/2/2024

FREEWAY DIVERSION

HARRISON COUNTY IOWA

I-29 NORTHBOUND

FROM: Exit 82 (F50) T0: Exit 89 (IA 127) **PLAN 2905** 2/7



CRITICAL LOCATIONS TO MONITOR FOR GLOBAL	AGENCIES TO NOTIFY Iowa DOT TMC	D: 515-237-3300
I-29 NB Off Ramp to US 30 WB US 75 NB at Blair (seven signals) US 75 NB at Tekamah (signalized ped crossing) US 75 NB to NE 51/IA 175 EB IA 175/7th St EB to I-29 NB On Ramp	Harrison County Emergency Communications Center Iowa State Patrol Comm. Center Nebraska State Patrol Comm. Center Washington County, NE Emergency Communications Center Burt County, NE Emergency Communications Center	712-644-2353 800-525-5555 402-331-3333 402-426-6868 402-374-2924

LOCAL	GLOBAL	CRITICAL	RESPONSE	AGENCY	DMS	TRAFFIC
DETOUR	DETOUR	LOCATIONS	PLAN	CONTACTS	MESSAGES	CONTROL
1/7	2/7	3/7	4/7	5/7	6/7	7/7

FREEWAY DIVERSIONHARRISON COUNTY IOWAI-29 NORTHBOUNDFROM: Exit 82 (F50) FROM: Exit

CRITICAL AREAS TO MONITOR

LOCATION EXIT SITUATION RESPONSE

Local Diversion - Primary

I-29 NB Off Ramp to Martin St WB	82	Traffic backing up onto interstate	Provide appropriate message on upstream DMS
Martin St WB at UP RR Crossing		Train blocking the crossing (Gates/Flashers)	Contact UP Railroad and notify local law enforcement
Main St NB at Modale (two stop signs)		Traffic backing up and significant delays due to two stop signs	Notify local law enforcement
Austin Ave NB to IA 127 WB		Traffic backing up and significant delays due to a stop sign	Notify local law enforcement
IA 127 WB to I-29 NB On Ramp	89	Traffic merging onto interstate	Monitor location

Local Diversion - Secondary

I-29 NB Off Ramp to F50/270th St EB	82	Traffic backing up onto interstate	Provide appropriate message on upstream DMS
F50/270th St EB to Loess Hills Trail NB		Traffic backing up and significant delays due to a stop sign	Notify local law enforcement
IA 127 EB at Garland Ave		Traffic backing up and significant delays due to a stop sign	Notify local law enforcement
IA 127 EB at UP RR Crossing		Train blocking the crossing (Gates/Flashers)	Contact UP Railroad and notify local law enforcement
IA 127 EB to I-29 NB On Ramp	89	Traffic merging onto interstate	Monitor location

Global Diversion

I-29 NB Off Ramp to US 30 WB	75	Traffic backing up onto interstate	Provide appropriate message on upstream DMS
US 75 NB at Blair (seven signals)		Traffic backing up and significant delays due to seven traffic signals	Notify local law enforcement
US 75 NB at Tekamah (signalized ped crossing)		Traffic backing up and significant delays due to a traffic signal	Notify local law enforcement
US 75 NB to NE 51/IA 175 EB		Traffic backing up and significant delays due to left turning vehicles	Notify local law enforcement
IA 175/7th St EB to I-29 NB On Ramp	112	Traffic returning to interstate	Monitor location

LOCAL	GLOBAL	CRITICAL	RESPONSE	AGENCY	DMS	TRAFFIC
DETOUR	DETOUR	LOCATIONS	PLAN	CONTACTS	MESSAGES	CONTROL
1/7	2/7	3/7	4/7	5/7	6/7	7/7

 FREEWAY DIVERSION
 HARRISON COUNTY IOWA
 I-29 NORTHBOUND
 FROM: Exit 82 (F50) TO: Exit 89 (IA 127)
 PLAN 2905 4/7

ALTERNATE ROUTE RESPONSE PLAN

Minor Impact to Traffic (Less Than 30 Minutes)

Off Peak -	Diversion not implemented:
Shoulder Blocked	On-scene traffic control
Off Peak -	Deploy informational DMS messaging for approaching traffic
Shoulder and One Lane Blocked	

Intermediate Impact to Traffic (30 Minutes to 2 Hours)

Peak Period -	Diversion not implemented:
Shoulder Blocked	On-scene traffic control
Off Period – Shoulder and One Lane Blocked	Deploy informational DMS messaging for approaching traffic
Peak Period – Shoulder and One Lane Blocked	Partial Diversion: On-scene traffic control Deploy informational DMS messaging for approaching traffic Deploy DMS messaging directing through traffic to use diversion routes Monitor local diversion routes at critical locations as needed
All Lanes Blocked	Full Diversion: On-scene traffic control Deploy DMS messaging directing all traffic to use diversion routes Deploy law enforcement to direct traffic at critical locations

Major Impact to Traffic (Greater Than 2 Hours)

Peak Period – Shoulder Blocked	Diversion not implemented: • On-scene traffic control
Off Period – Shoulder and One Lane Blocked	Deploy informational DMS messaging for approaching traffic
Peak Period – Shoulder and One Lane Blocked	Partial/Discretionary Diversion: Deploy cones, barricades, and other appropriate traffic control devices Deploy informational DMS messaging for approaching traffic Deploy DMS messaging directing through traffic to use diversion routes Divert traffic to local diversion routes at discretion of incident commander
All Lanes Blocked	Full Diversion: Deploy cones, barricades, and other appropriate traffic control devices Deploy DMS messaging directing all traffic to use diversion routes Deploy law enforcement to direct traffic at critical locations

LOCAL	GLOBAL	CRITICAL	RESPONSE	AGENCY	DMS	TRAFFIC
DETOUR	DETOUR	LOCATIONS	PLAN	CONTACTS	MESSAGES	CONTROL
1/7	2/7	3/7	4/7	5/7	6/7	7/7

Iowa DOT TMC: 515-237-3300 ENSURE ALL OVERWEIGHT AND OVERSIZE VEHICLES ARE PARKED SAFELY

FREEWAY DIVERSION

HARRISON COUNTY IOWA

I-29 NORTHBOUND

FROM: Exit 82 (F50)

T0: Exit 89 (IA 127)

PLAN 2905 5A/7

CRITICAL CONTACTS

Harrison County Emergency Communications Center 712-644-2353

lowa DOT Statewide TMC/MVE 515-237-3300

lowa State Patrol Comm. Center 800-525-5555

Nebraska State Patrol Comm. Center 402-331-3333 Washington County, NE Emergency Communications Center 402-426-6868

Burt County, NE Emergency Communications Center 402-374-2924

RESPONSIBILITIES

Harrison County Emergency Communications Center

712-644-2353

Coordinate with the incident commander as to whether a diversion route is needed and which one should be implemented.

- Notify Iowa DOT statewide TMC of route implemented, incident specific or maintenance needs, and who the incident commander is.
- Dispatch County Sheriff, local law enforcement, and fire departments as needed.
- Inform local municipalities and other jurisdictions that a diversion route is being implemented.
- Deploy law enforcement to direct traffic at critical locations as needed.

Emergency Responders:

- Secure scene.
- Provide incident information, diversion route recommendations, and towing needs to E911.
- Minimize impact to traffic.
- Provide manual traffic control as needed, or as directed by E911 at critical locations.

Iowa DOT Statewide TMC/MVE

515-237-3300

Deploy informational DMS and 511 messages to alert motorists of construction, delays, incidents, closures, etc. and/or directional DMS messaging to direct traffic to the implemented diversion route.

- Monitor incidents and critical locations along the implemented diversion route.
- Coordinate with Iowa DOT maintenance facilities regarding traffic control needs.
- Deploy PDMS and Portable CCTV devices as needed for longer duration incidents.
- Coordinate with local municipalities regarding the modification of signals, signal timing, or stop signs.
- Coordinate with railroad authority regarding key crossings along the implemented diversion route.

Iowa State Patrol Comm. Center

515-323-4360

Dispatch State Patrol.

On-Scene Incident Commander:

- Secure scene.
- Notify appropriate communications center of incident location, anticipated duration, affected lanes, and identify the incident commander.
- Coordinate with the communications center regarding diversion route needs.
- Minimize impact to traffic through coordination of on-scene traffic control.
- Ensure overweight and oversize vehicles are parked.
- When the incident is safely cleared, notify the appropriate communications center that the diversion route is no longer needed.

LOCAL	GLOBAL	CRITICAL	RESPONSE	AGENCY	DMS	TRAFFIC
DETOUR	DETOUR	LOCATIONS	PLAN	CONTACTS	MESSAGES	CONTROL
1/7	2/7	3/7	4/7	5/7	6/7	7/7

FREEWAY DIVERSION

HARRISON COUNTY IOWA

I-29 NORTHBOUND

FROM: Exit 82 (F50)

T0: Exit 89 (IA 127)

PLAN 2905 5A/7

CRITICAL CONTACTS

Nebraska State Patrol Comm. Center

402-331-3333

Monitor global diversion routes in Nebraska and Missouri

- · Provide manual traffic control as needed
- Deploy appropriate DMS messages

Washington County, NE Emergency Communications Center

402-426-6868

Inform emergency responders and local municipalities that a diversion route is being implemented.

- Monitor critical locations.
- Provide manual traffic control as needed, or as directed by E911 at critical locations.
- Notify Iowa DOT statewide TMC of any issues along the implemented diversion route.

Coordinate with Iowa DOT statewide TMC regarding any maintenance or traffic control needs

Burt County, NE Emergency Communications Center

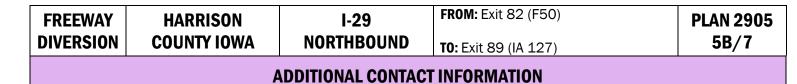
402-374-2924

Inform emergency responders and local municipalities that a diversion route is being implemented.

- · Monitor critical locations.
- Provide manual traffic control as needed, or as directed by E911 at critical locations.
- Notify Iowa DOT statewide TMC of any issues along the implemented diversion route.

Coordinate with Iowa DOT statewide TMC regarding any maintenance or traffic control needs

LOCAL	GLOBAL	CRITICAL	RESPONSE	AGENCY	DMS	TRAFFIC
DETOUR	DETOUR	LOCATIONS	PLAN	CONTACTS	MESSAGES	CONTROL
1/7	2/7	3/7	4/7	5/7	6/7	7/7



Harrison County Emergency Communications Center							
Harrison County Sheriff	612-664-2244						
Harrison County Emergency	712-644-5353						
Management							
Harrison County Engineering Dept	712-644-3412						
Modale Police Department	712-644-2244						
Modale Fire Department	712-309-6231						
Mondamin Police Department	712-644-2244						
Mondamin Fire Department	712-592-0179						
Mondamin Department of Public Works	712-420-0532						

Iowa DOT Statewide TMC/MVE							
Iowa DOT Statewide TMC (Toll Free)	888-449-9672						
Iowa DOT Maint. Manager – District 4	712-388-6889						
Iowa DOT Main Garage – Missouri Valley	712-642-2178						
Iowa DOT Motor Vehicle Enforcement	515-237-3300						
Union Pacific Railway Co. (UP)	402-544-5000						

Iowa State Patrol Comm. Center					
Iowa State Patrol - District 4 712-263-4621					

Nebraska State Patrol Comm. Center				
Nebraska DOT DOC 402-331-5993				

Washington County, NE Emergency Communications Center					
Washington County Sheriff	402-426-6866				
Washington County Emergency	402-426-6860				

Burt County, NE Emergency Communications Center					
Burt County Sheriff	402-374-2900				
Burt County Emergency Management	402-374-2944				

LOCAL	GLOBAL	CRITICAL	RESPONSE	AGENCY	DMS	TRAFFIC
DETOUR	DETOUR	LOCATIONS	PLAN	CONTACTS	MESSAGES	CONTROL
1/7	2/7	3/7	4/7	5/7	6/7	7/7

Iowa DOT TMC: 515-237-3300 ENSURE ALL OVERWEIGHT AND OVERSIZE VEHICLES ARE PARKED SAFELY

 FREEWAY DIVERSION
 HARRISON COUNTY IOWA
 I-29 NORTHBOUND
 FROM: Exit 82 (F50) TO: Exit 89 (IA 127)
 PLAN 2905 FROM: Exit 89 (IA 127)

DMS MESSAGES

	Sign Location	Page 1	Page 2
LOCAL PRIMARY	I-29 NB @ Pigeon Creek - SM	I-29 NB CLOSED EXIT 82	USE EXIT 82 MODALE
	I-29 NB @ Honey Creek - SM	I-29 NB CLOSED EXIT 82	USE EXIT 82 MODALE
	I-29 NB @ MoValley - SM	I-29 NB CLOSED EXIT 82	USE EXIT 82 MODALE
	I-880 WB @ Old Lincoln - SM	I-29 NB CLOSED EXIT 82	USE EXIT 82 MODALE

L ARY	Sign Location	Page 1	Page 2
LOCAI SECONDA	NO DI	MS AVAILABLE	

;AL	Sign Location	Page 1	Page 2	
GLOB	NO DI	MS AVAILABLE		

LOCAL	GLOBAL	CRITICAL	RESPONSE	AGENCY	DMS	TRAFFIC
DETOUR	DETOUR	LOCATIONS	PLAN	CONTACTS	MESSAGES	CONTROL
1/7	2/7	3/7	4/7	5/7	6/7	7/7

Iowa DOT TMC: 515-237-3300 ENSURE ALL OVERWEIGHT AND OVERSIZE VEHICLES ARE PARKED SAFELY

FREEWAY	HARRISON	I-29	FROM: Exit 82 (F50) T0: Exit 89 (IA 127)	PLAN 2905
DIVERSION	COUNTY IOWA	NORTHBOUND		7/7
		TRAFFIC CO	NTP∩I	

LOCATION	INITIAL ACTION/RESOURCE	EXTENDED ACTION/RESOURCE	
I-29 NB Off Ramp to Martin St WB	Detour signing	Monitor location	
Martin St WB at UP RR Crossing	Monitor location and coordinate with local law enforcement as necessary	Coordinate with UP and CC Railway and local law enforcement as necessary	
Main St NB at Modale (two stop signs)	Detour signing	Manual traffic control (as needed/peak periods)	
Austin Ave NB to IA 127 WB	Detour signing	Manual traffic control (as needed/peak periods)	

Local Diversion - Secondary

Monitor location

Monitor location

IA 127 WB to I-29 NB On Ramp

I-29 NB Off Ramp to F50/270th St EB	Detour signing	Monitor location	
F50/270th St EB to Loess Hills Trail NB	Detour signing	Manual traffic control (as needed/peak periods)	
IA 127 EB at Garland Ave Detour signing		Manual traffic control (as needed/peak periods)	
IA 127 EB at UP RR Crossing	Monitor location and coordinate with local law enforcement as necessary	Coordinate with UP Railway and local law enforcement as necessary	
IA 127 EB to I-29 NB On Ramp	Monitor location	Monitor location	

Global Diversion

I-29 NB Off Ramp to US 30 WB	Detour signing	Monitor location
US 75 NB at Blair (seven signals)	Detour signing	Manual traffic control (as needed/peak periods)
US 75 NB at Tekamah (signalized ped crossing)	Detour signing	Manual traffic control (as needed/peak periods)
US 75 NB to NE 51/IA 175 EB	Detour signing	Monitor location
IA 175/7th St EB to I-29 NB On Ramp	Monitor location	Monitor location

LOCAL	GLOBAL	CRITICAL	RESPONSE	AGENCY	DMS	TRAFFIC
DETOUR	DETOUR	LOCATIONS	PLAN	CONTACTS	MESSAGES	CONTROL
1/7	2/7	3/7	4/7	5/7	6/7	7/7

FREEWAY DIVERSIONHARRISON COUNTY IOWAI-29 NORTHBOUNDFROM: Exit 82 (F50) FROM: Exit

TRAFFIC CONTROL

LOCAL	GLOBAL	CRITICAL	RESPONSE	AGENCY	DMS	TRAFFIC
DETOUR	DETOUR	LOCATIONS	PLAN	CONTACTS	MESSAGES	CONTROL
1/7	2/7	3/7	4/7	5/7	6/7	7/7