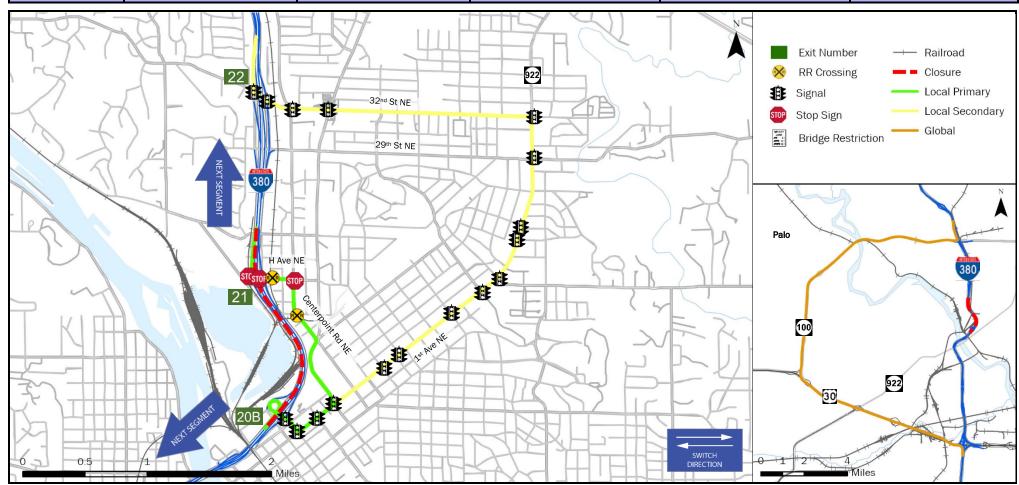
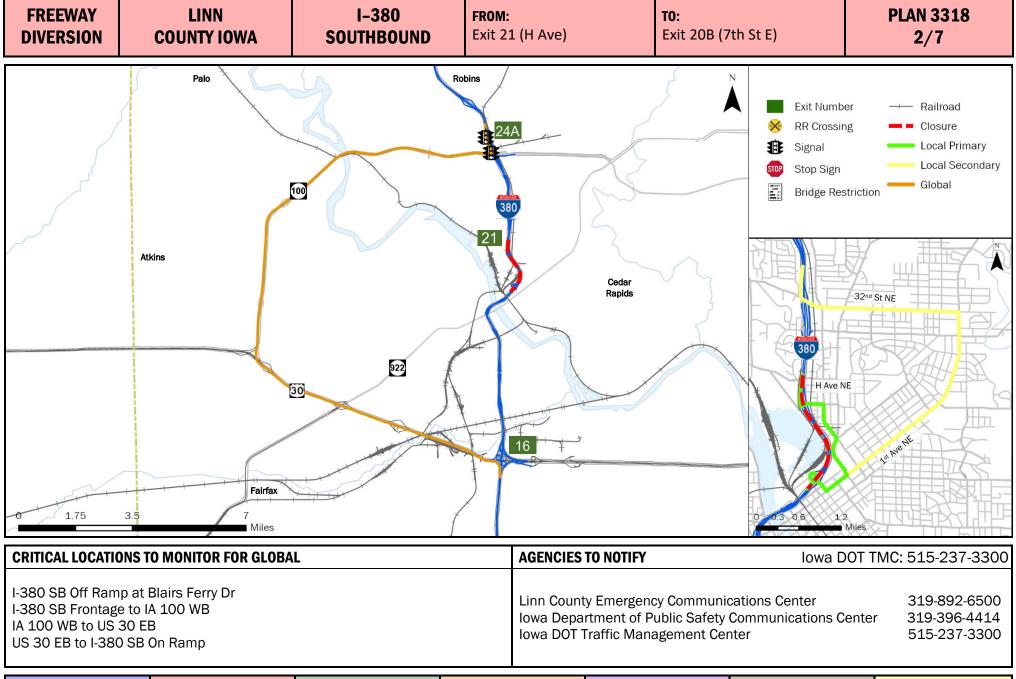
FREEWAY DIVERSIONLINN COUNTY IOWAI-380 SOUTHBOUNDFROM: Exit 21 (H Ave)TO: Exit 20B (7th St E)PLAN 3318 Exit 20B (7th St E)



CRITICAL LOCATIONS TO MONITOR FOR LO	CAL PRIMARY	AGENCIES TO NOTIFY	Iowa DOT TMC:	515-237-3300
I-380 SB Off Ramp to H Ave NE EB H Ave NE EB to Center Point Rd NE SB Center Point Rd NE SB at RR Crossing Coe Rd NE SB to IA 922/1st Ave NE WB IA 922/1st Ave NE WB to 8th St NE NB		Linn County Emergency Communications Co lowa Department of Public Safety Communi lowa DOT Traffic Management Center		319-892-6500 319-396-4414 515-237-3300

LOCAL	GLOBAL	CRITICAL	RESPONSE	AGENCY	DMS	TRAFFIC
DETOUR	<b>DETOUR</b>	LOCATIONS	PLAN	CONTACTS	MESSAGES	CONTROL
1/7	2/7	3/7	4/7	5/7	6/7	7/7

Last update: 8/5/2022



LOCAL	GLOBAL	CRITICAL	RESPONSE	AGENCY	DMS	TRAFFIC
DETOUR	DETOUR	LOCATIONS	PLAN	CONTACTS	MESSAGES	CONTROL
1/7	2/7	3/7	4/7	5/7	6/7	7/7

FREEWAY DIVERSION

LINN COUNTY IOWA I-380 SOUTHBOUND

FROM: Exit 21 (H Ave)
T0: Exit 20B (7th St E)

PLAN 3318 3/7

## **CRITICAL AREAS TO MONITOR**

LOCATION	EXIT	SITUATION	RESPONSE
		<b>Local Diversion - Primary</b>	
I-380 SB Off Ramp to H Ave NE EB	21	Traffic backing up onto interstate	Provide appropriate message on upstream DMS
H Ave NE EB to Center Point Rd NE SB		Traffic backing up and significant delays due to 2 stop signs and/or train blocking the crossing	Contact UP Railroad and notify local law enforcement
Center Point Rd NE SB at RR Crossing		Train blocking the crossing (Flashers)	Contact UP Railroad and notify local law enforcement
Coe Rd NE SB to IA 922/1st Ave NE WB		Traffic backing up and significant delays due to a traffic signal	Notify local law enforcement
IA 922/1st Ave NE WB to 8th St NE NB		Traffic backing up and significant delays due to 2 traffic signals	Notify local law enforcement
8th St NE NB to I-380 SB On Ramp	20B	Traffic backing up and significant delays due to a traffic signal	Notify local law enforcement

# **Local Diversion - Secondary**

I-380 SB Off Ramp to 32nd St NE EB	22	Traffic backing up onto interstate	Provide appropriate message on upstream DMS
32 <sub>nd</sub> St NE EB to 1 <sub>st</sub> Ave NE SB		Traffic backing up and significant delays due to 4 traffic signals	Notify local law enforcement
1st Ave NE SB to 8th St NE NB		Traffic backing up and significant delays due to 11 traffic signals	Notify local law enforcement
8th St NE NB to I-380 SB On Ramp	20B	Traffic backing up and significant delays due to a traffic signal	Notify local law enforcement

# **Global Diversion**

I-380 SB Off Ramp at Blairs Ferry Dr	24	Traffic backing up and significant delays due to a traffic signal	Notify local law enforcement
I-380 SB Frontage to IA 100 WB		Traffic merging onto highway	Monitor location
IA 100 WB to US 30 EB		Traffic merging onto highway	Monitor location
US 30 EB to I-380 SB On Ramp	252B	Traffic merging onto interstate	Monitor location

LOCAL	GLOBAL	CRITICAL	RESPONSE	AGENCY	DMS	TRAFFIC
DETOUR	DETOUR	LOCATIONS	PLAN	CONTACTS	MESSAGES	CONTROL
1/7	2/7	3/7	4/7	5/7	6/7	7/7

FREEWAY DIVERSIONLINN COUNTY IOWAI-380 SOUTHBOUNDFROM: Exit 21 (H Ave) T0: Exit 20B (7th St E)PLAN 3318 FROM: Exit 20B (7th St E)

### **ALTERNATE ROUTE RESPONSE PLAN**

## **Minor Impact to Traffic (Less Than 30 Minutes)**

Off Peak -	Diversion not implemented:
Shoulder Blocked	On-scene traffic control
Off Peak -	Deploy informational DMS messaging for approaching traffic
Shoulder and One Lane Blocked	

### **Intermediate Impact to Traffic (30 Minutes to 2 Hours)**

Peak Period – Shoulder Blocked	Diversion not implemented:  • On-scene traffic control
Off Period – Shoulder and One Lane Blocked	Deploy informational DMS messaging for approaching traffic
Peak Period – Shoulder and One Lane Blocked	<ul> <li>Partial Diversion:</li> <li>On-scene traffic control</li> <li>Deploy informational DMS messaging for approaching traffic</li> <li>Deploy DMS messaging directing through traffic to use diversion route</li> <li>Monitor local diversion routes at critical locations as needed</li> </ul>
All Lanes Blocked	Full Diversion:  On-scene traffic control  Deploy DMS messaging directing all traffic to use diversion routes  Deploy law enforcement to direct traffic at critical locations

# **Major Impact to Traffic (Greater Than 2 Hours)**

Peak Period -	Diversion not implemented:
Shoulder Blocked	On-scene traffic control
Off Period – Shoulder and One Lane Blocked	Deploy informational DMS messaging for approaching traffic
Peak Period -	Partial/Discretionary Diversion:
Shoulder and One Lane Blocked	Deploy cones, barricades, and other appropriate traffic control devices
	Deploy informational DMS messaging for approaching traffic
	Deploy DMS messaging directing through traffic to use diversion route
	Divert traffic to local diversion routes at discretion of incident commander
All Lanes Blocked	Full Diversion:
	Deploy cones, barricades, and other appropriate traffic control devices
	Deploy DMS messaging directing all traffic to use diversion routes
	Deploy law enforcement to direct traffic at critical locations

LOCAL	GLOBAL	CRITICAL	RESPONSE	AGENCY	DMS	TRAFFIC
DETOUR	DETOUR	LOCATIONS	PLAN	CONTACTS	MESSAGES	CONTROL
1/7	2/7	3/7	4/7	5/7	6/7	7/7

FREEWAY	LINN	I-380	FROM: Exit 21 (H Ave) T0: Exit 20B (7th St E)	PLAN 3318		
DIVERSION	COUNTY IOWA	SOUTHBOUND		5A/7		
CRITICAL CONTACTS						

Linn County Emergency Communications Center 319-892-6500 lowa DOT Traffic Management Center 515-237-3300 Iowa Department of Public Safety
Communications Center
319-396-4414

### **RESPONSIBILITIES**

### **Linn County Emergency Communications Division**

319-892-6275

Coordinate with the incident commander as to whether a diversion route is needed and which one should be implemented.

- Notify Iowa DOT statewide TMC of route implemented, incident specific or maintenance needs, and who the incident commander is.
- Dispatch County Sheriff, local law enforcement, and fire departments as needed.
- Inform local municipalities and other jurisdictions that a diversion route is being implemented.
- Deploy law enforcement to direct traffic at critical locations as needed.

#### **Emergency Responders:**

- Secure scene.
- Provide incident information, diversion route recommendations, and towing needs to E911.
- Minimize impact to traffic.
- Ensure overweight and oversize vehicles are parked.
- Provide manual traffic control as needed, or as directed by E911 at critical locations.

#### **Iowa DOT Traffic Management Center**

515-237-3300

Deploy informational DMS and 511 messages to alert motorists of construction, delays, incidents, closures, etc. and/or directional DMS messaging to direct traffic to the implemented diversion route.

- Monitor incidents and critical locations along the implemented diversion route.
- Coordinate with Iowa DOT maintenance facilities regarding traffic control needs.
- Deploy PDMS and Portable CCTV devices as needed for longer duration incidents.
- Coordinate with local municipalities regarding the modification of signals, signal timing, or stop signs.
- Coordinate with railroad authority regarding key crossings along the implemented diversion route.

### **Iowa Department of Public Safety Communications Center**

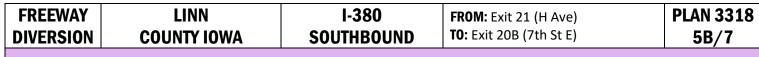
319-396-4414

Dispatch State Patrol.

#### On-Scene Incident Commander:

- Secure scene.
- Notify appropriate communications center of incident location, anticipated duration, affected lanes, and identify the incident commander.
- Coordinate with the communications center regarding diversion route needs.
- Minimize impact to traffic through coordination of on-scene traffic control.
- Ensure overweight and oversize vehicles are parked.
- When the incident is safely cleared, notify the appropriate communications center that the diversion route is no longer needed.

LOCAL	GLOBAL	CRITICAL	RESPONSE	AGENCY	DMS	TRAFFIC
DETOUR	DETOUR	LOCATIONS	PLAN	CONTACTS	MESSAGES	CONTROL
1/7	2/7	3/7	4/7	5/7	6/7	7/7



## **ADDITIONAL CONTACT INFORMATION**

Linn County Emergency Communications Division					
Linn County Sheriff	319-892-6100				
Linn County Emergency	319-892-6500				
Management					
Linn County Engineering Department	319-892-6404				
Cedar Rapids Police Department	319-286-5529				
Cedar Rapids Fire Department	319-286-5200				
Hiawatha Police Department	319-393-1212				
Hiawatha Fire Department	319-393-4180				

Iowa Department of Public Safety Communications				
Center				
Iowa State Patrol – District 9	319-266-2677			

Iowa DOT Traffic Management Center					
Iowa DOT Statewide TMC (Toll Free)	888-449-9672				
Iowa DOT Maint. Supervisor – Cedar Rapids	319-350-1764				
Iowa DOT Main Garage - Cedar Rapids	319-364-8189				
Iowa DOT Maint. Supervisor –Marion	319-480-0588				
Iowa DOT Main Garage – Marion	319-373-1277				
Union Pacific Railway Co.	402-544-5000				
Chicago, Central and Pacific Railroad Co.	514-399-8740				
Cedar Rapids and Iowa City Railway Co.	319-786-3698				
Iowa DOT Motor Vehicle Enforcement	515-237-3300				

LOCAL	GLOBAL	CRITICAL	RESPONSE	AGENCY	DMS	TRAFFIC
DETOUR	DETOUR	LOCATIONS	PLAN	CONTACTS	MESSAGES	CONTROL
1/7	2/7	3/7	4/7	5/7	6/7	7/7

FREEWAY LINN I-380 FROM: Exit 21 (H Ave) DIVERSION COUNTY IOWA SOUTHBOUND TO: Exit 20B (7th St E) 6/7

DMS MESSAGES

IL NRY	Sign Location	Page 1	Page 2
LOC/	I-380 SB @ 29th – OH	ROAD CLOSED AT EXIT 21 USE ALT ROUTE	

_ ARY	Sign Location	Page 1	Page 2
LOCAI SECONDA	NO DI	MS AVAILABLE	

JA!	Sign Location	Page 1	Page 2
GLOB	NO DI	MS AVAILABLE	

LOCAL	GLOBAL	CRITICAL	RESPONSE	AGENCY	DMS	TRAFFIC
DETOUR	DETOUR	LOCATIONS	PLAN	CONTACTS	MESSAGES	CONTROL
1/7	2/7	3/7	4/7	5/7	6/7	7/7

FREEWAY DIVERSION

LINN COUNTY IOWA I-380 SOUTHBOUND

FROM: Exit 21 (H Ave)
T0: Exit 20B (7th St E)

PLAN 3318 7/7

# TRAFFIC CONTROL

LOCATION	INITIAL ACTION/RESOURCE	EXTENDED ACTION/RESOURCE

# **Local Diversion - Primary**

I-380 SB Off Ramp to H Ave NE EB	Detour signing	Monitor location
H Ave NE EB to Center Point Rd NE SB	Monitor location Coordinate with local law enforcement as necessary	Coordinate with UP Railway and manual traffic control (as needed/peak periods)
Center Point Rd NE SB at RR Crossing	Monitor location Coordinate with local law enforcement as necessary	Coordinate with UP Railway and local law enforcement as necessary
Coe Rd NE SB to IA 922/1st Ave NE WB	Detour signing	Manual traffic control (as needed/peak periods)
IA 922/1st Ave NE WB to 8th St NE NB	Detour signing	Manual traffic control (as needed/peak periods)
8th St NE NB to I-380 SB On Ramp	Detour signing	Manual traffic control (as needed/peak periods)

# **Local Diversion - Secondary**

I-380 SB Off Ramp to 32nd St NE EB	Detour signing	Monitor location
32nd St NE EB to 1st Ave NE SB	Detour signing	Manual traffic control (as needed/peak periods)
1st Ave NE SB to 8th St NE NB	Detour signing	Manual traffic control (as needed/peak periods)
8th St NE NB to I-380 SB On Ramp	Detour signing	Manual traffic control (as needed/peak periods)

### **Global Diversion**

I-380 SB Off Ramp at Blairs Ferry Dr	Detour signing	Manual traffic control (as needed/peak periods)	
I-380 SB Frontage to IA 100 WB	Monitor location	Monitor location	
IA 100 WB to US 30 EB	Monitor location	Monitor location	
US 30 EB to I-380 SB On Ramp	Monitor location	Monitor location	

LOCAL	GLOBAL	CRITICAL	RESPONSE	AGENCY	DMS	TRAFFIC
DETOUR	DETOUR	LOCATIONS	PLAN	CONTACTS	MESSAGES	CONTROL
1/7	2/7	3/7	4/7	5/7	6/7	7/7